## Weather Intelligence for Educational Services

StormGeo

### // Critical alerting, monitoring and planning for school districts, colleges and universities

# Ensure safety of students and staff

Advanced monitoring & alerting for allweather events

Location specific weather conditions for multiple points

Easy to read dashboards and maps

// For more information or to schedule a call with a representative, email us at info@stormgeo.com

stormgeo.com

Critical decision-making based on precise, point location weather information is necessary to determine delays and closures to avoid endangering students and staff. StormGeo's advanced forecasting capabilities allow educational leaders to confidently evaluate conditions and make informed decisions based on scientific data and expert insights.

### **Key Features and Benefits:**

- *II* Web-based dashboard displays current and forecast weather threats for multiple fixed asset locations with intuitive color-coded, traffic-light indicators.
- II Identify threatened locations with risk and timing information for severe weather conditions including: heavy rainfall risk, snow risk, flood risk, wind risk, severe thunderstorm risks and more
- *II* Dependable access to expert meteorologists 24/7/365 to guide you through the forecast and provide insights.

StormGeo was incredibly helpful in providing clear, usable information to inform decision makers during our conference call.

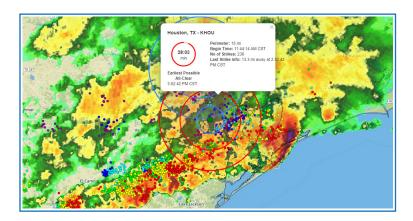
**Charles Fritz Kuebler** University of Texas Medical Branch at Galveston

### **StormGeo**

### Severe Weather Alerting & Monitoring

Flooding, lightning, wind and snow can cause delays and closures for schools and school events. StormGeo provides site-specific alerts, forecasts and planning tools to protect your students, faculty and facilities during all-weather events.

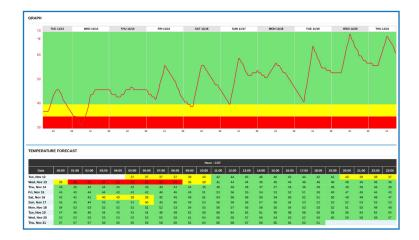
StormGeo Vortex Portal showing Lightning Proximity Alert with All Clear count-down timer.

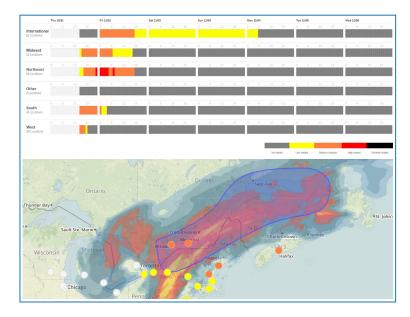


### **Critical Temperature Advisory**

Extreme hot and cold temperatures can have a significant impact on students, staff, facilities and equipment. Critical Temperature Advisories provide a 10-day forecast with hourly weather windows, color-coded to easily identify the days and times when extreme temperatures are beyond acceptable parameters.

StormGeo Vortex Portal showing a Critical Weather Advisory for cold weather temperature with daily and hourly views.





#### **Business Decision Guidance**

The Business Decision Guidance (BDG) Dashboard is a decision support solution that facilitates severe weather preparedness planning, action initiation and execution.

Business Decision Guidance Dashboard on StormGeo Vortex portal. The model shows global 7-day color-coded risk levels with map highlighting regions threatened by high winds in NE U.S./ SE Canada.

### StormGeo

StormGeo is a global provider of advanced weather intelligence and decision support services-relied upon to maintain business continuity, avoid supply chain disruption, protect assets and maximize productivity for industries including healthcare, manufacturing, insurance, telecom, hospitality and the public sector. Our products and services help clients manage risk, optimize performance, reduce costs and increase revenue. As a participant in the UN Global Compact for Sustainable Ocean Business, our passion for weather and the protection of natural resources motivates us to support our clients in making informed, environmentally responsible business decisions. For more information, visit www.stormgeo.com.